F. Appendices

Appendix A Study area diagrams

Figure 1 Study area and Local Areas

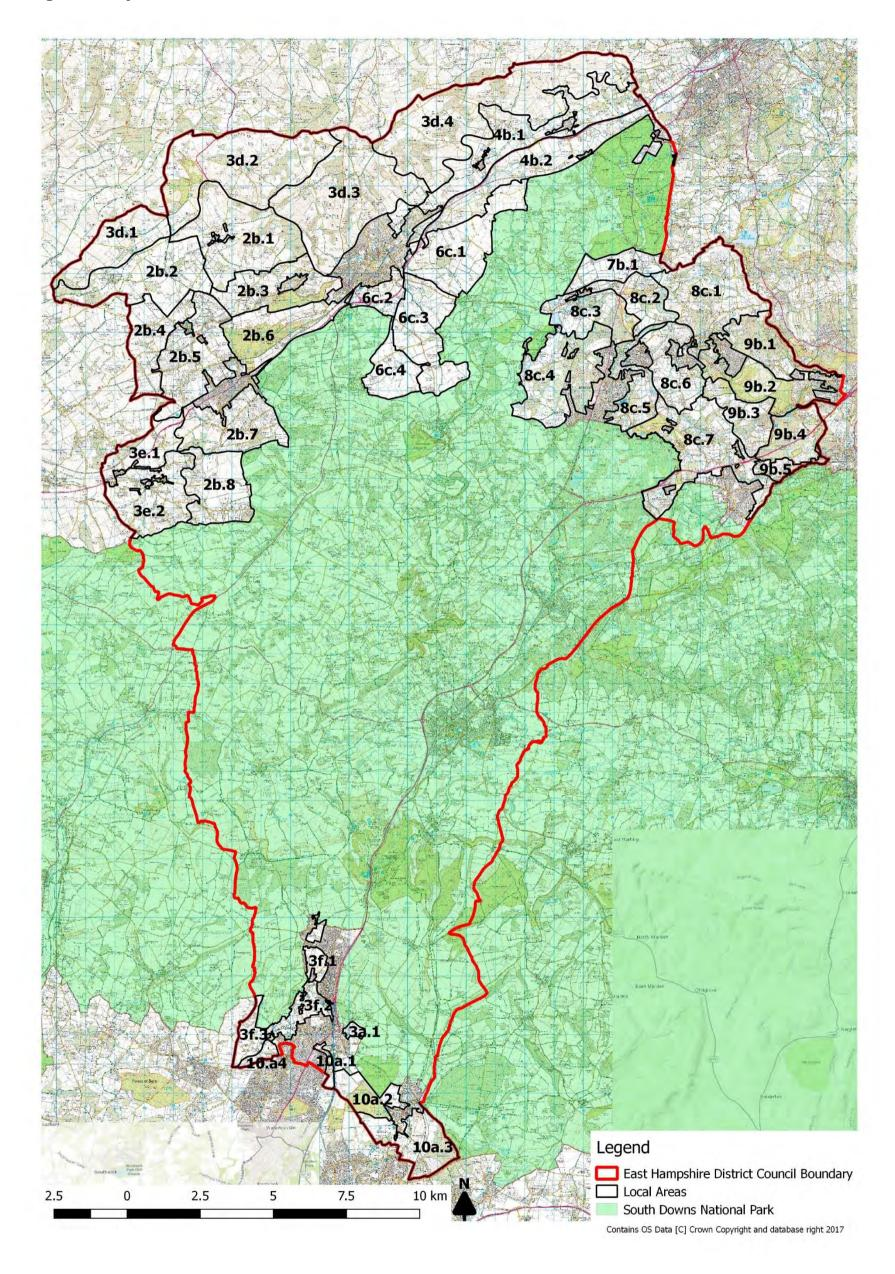


Figure 2 Landscape Designations

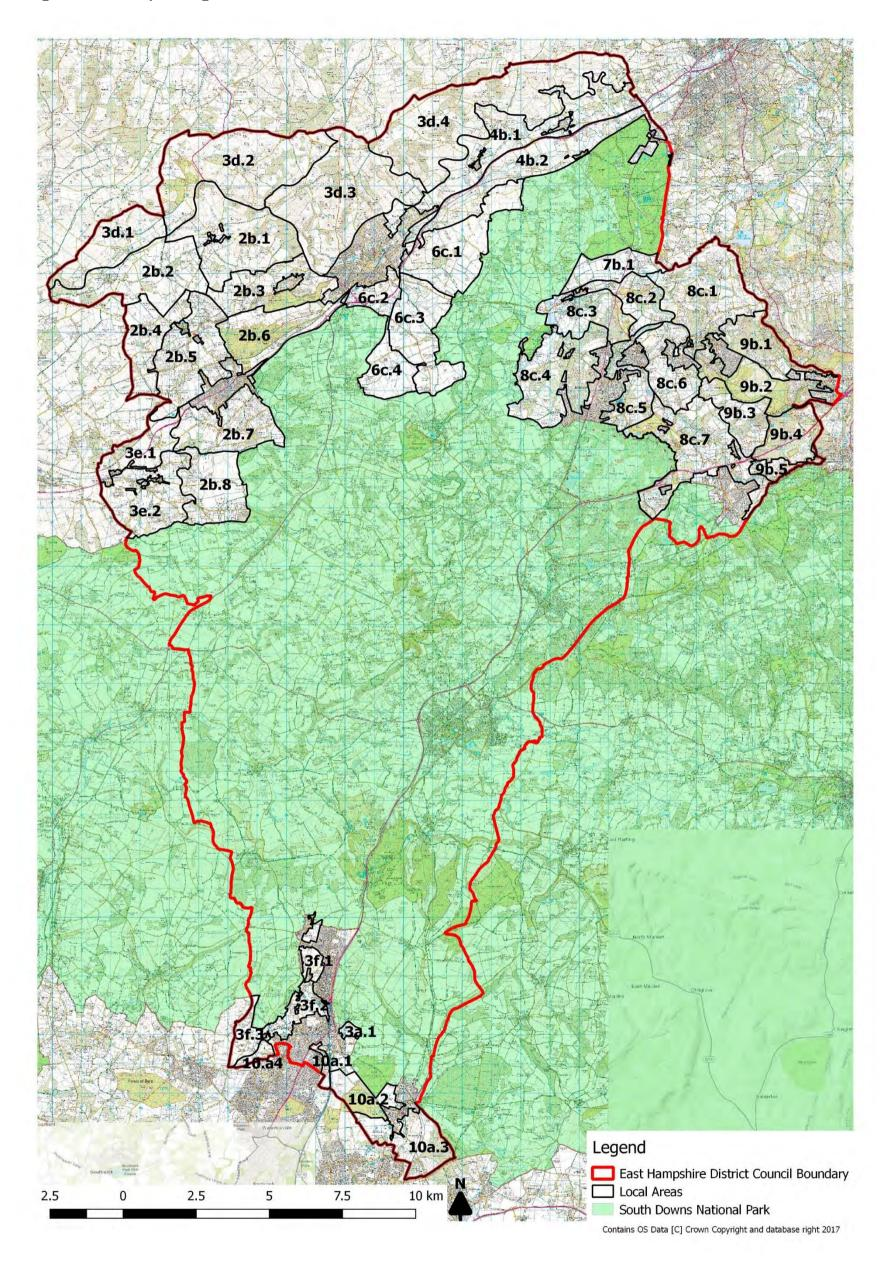


Figure 3 Planning policy

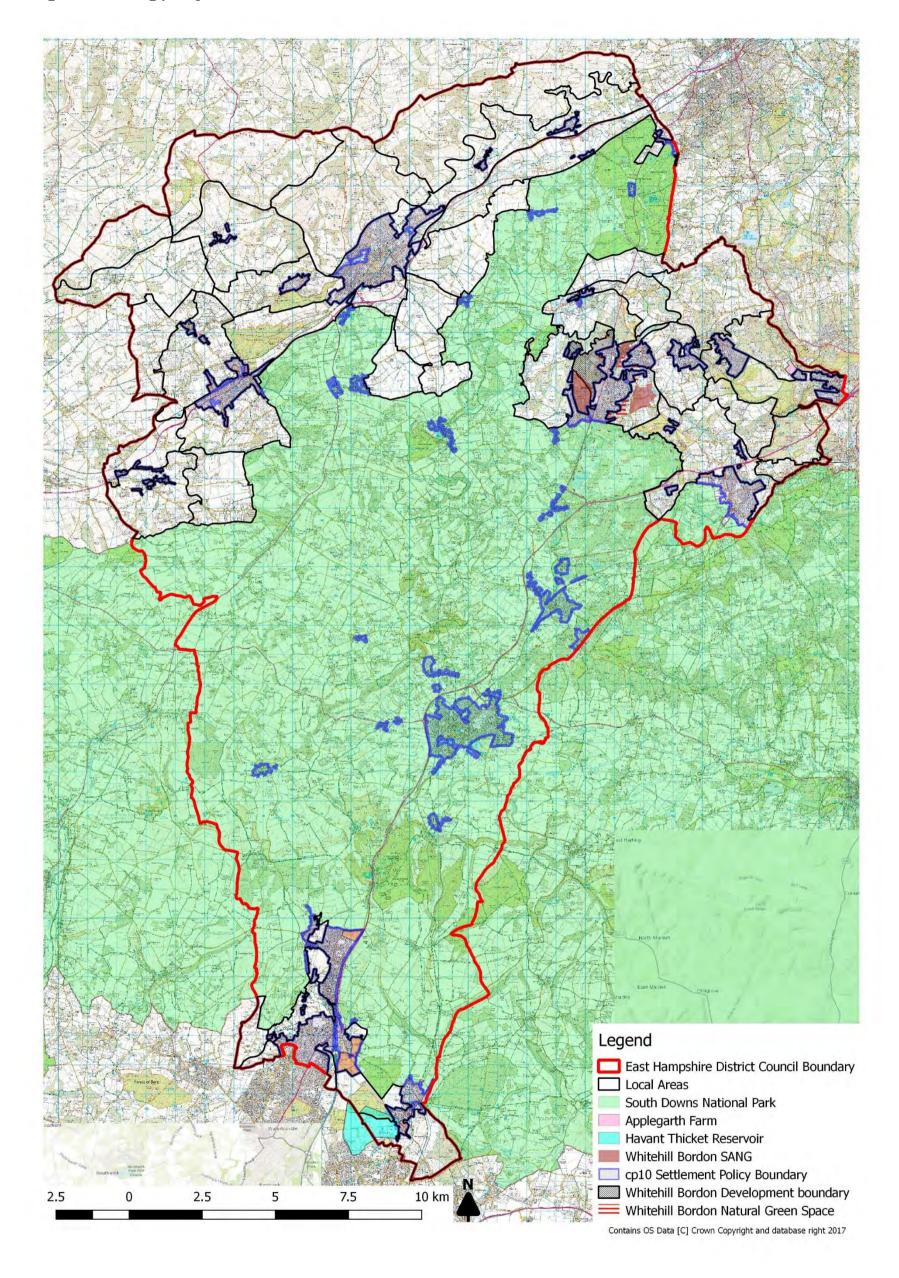


Figure 4 South Downs National Park constraints

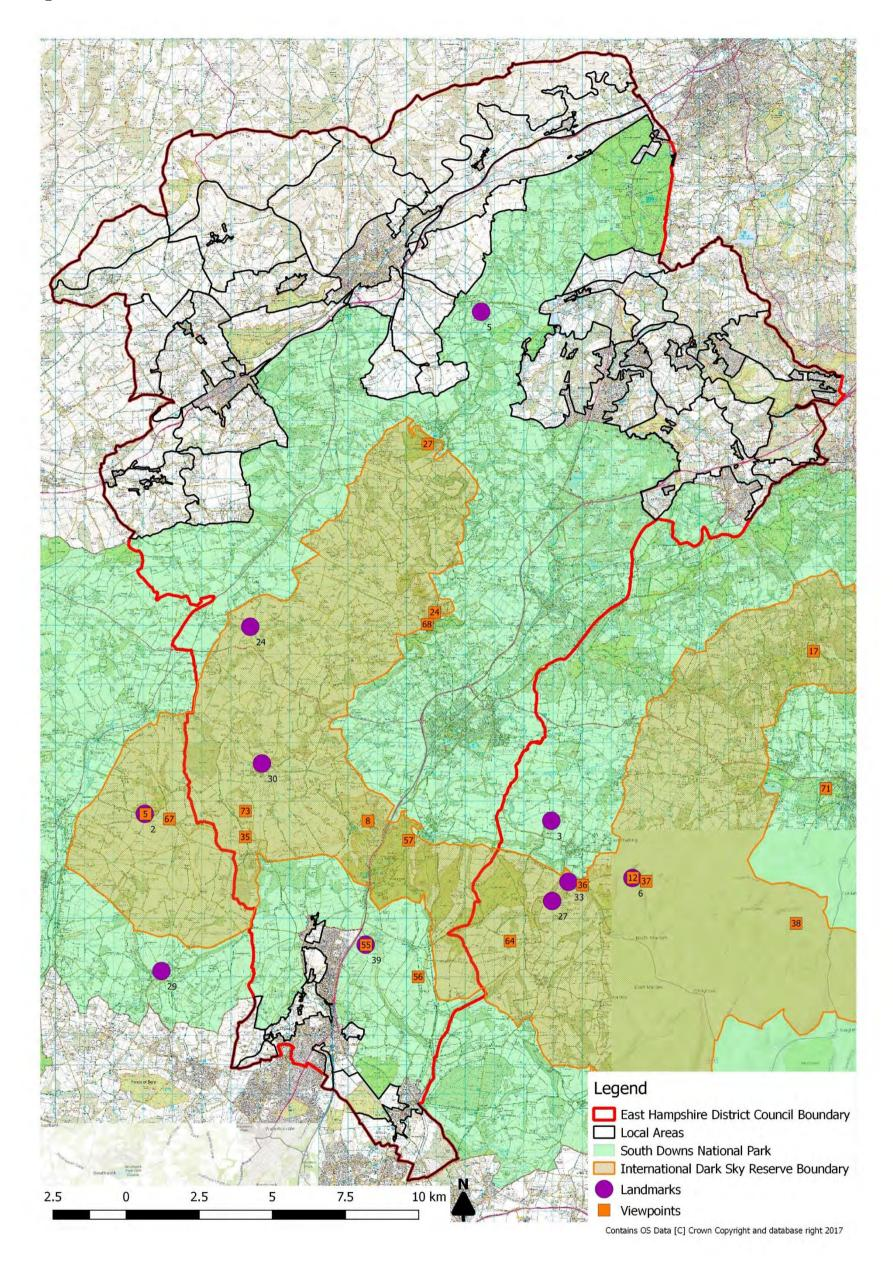


Figure 5 EHDC Landscape character areas

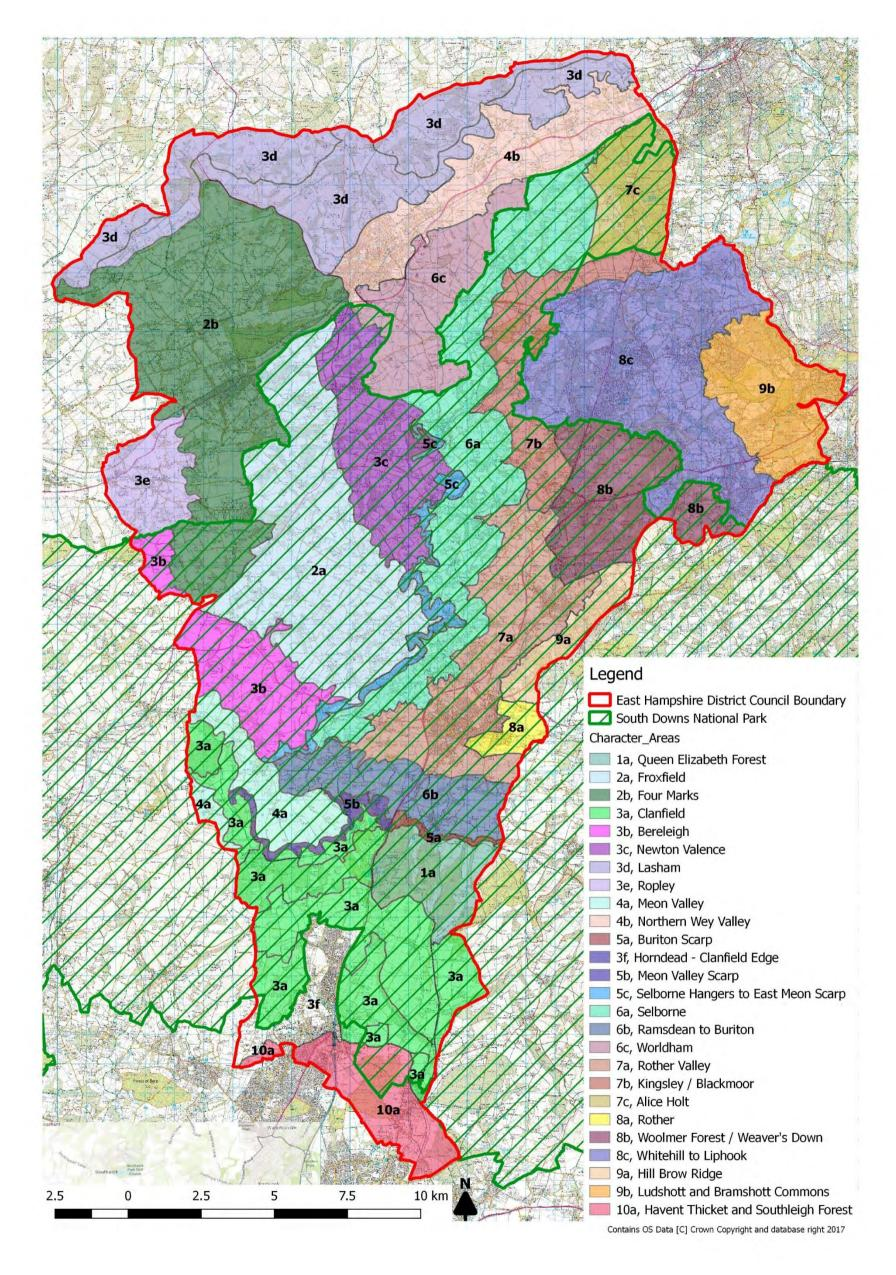


Figure 6 EHDC landscape character types

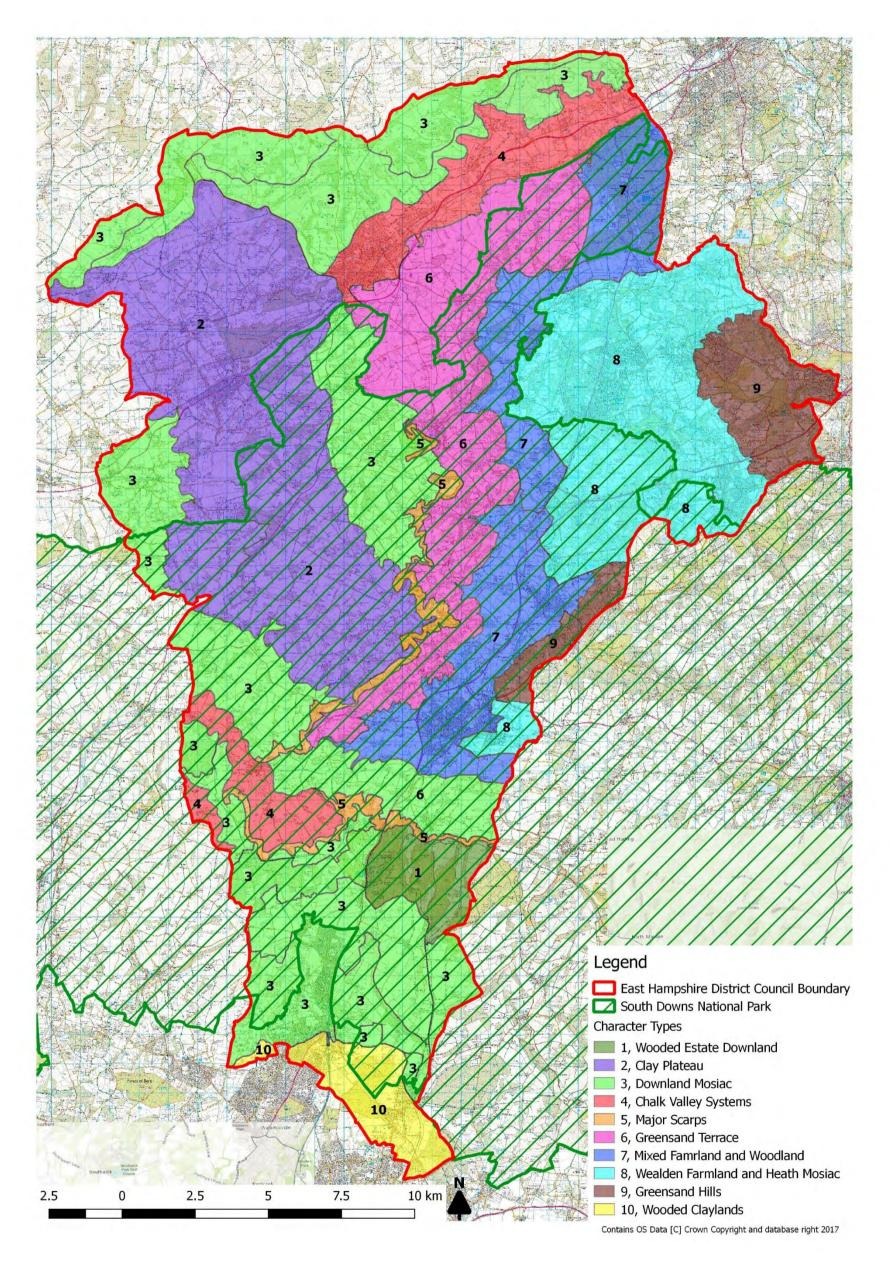


Figure 7 Topography

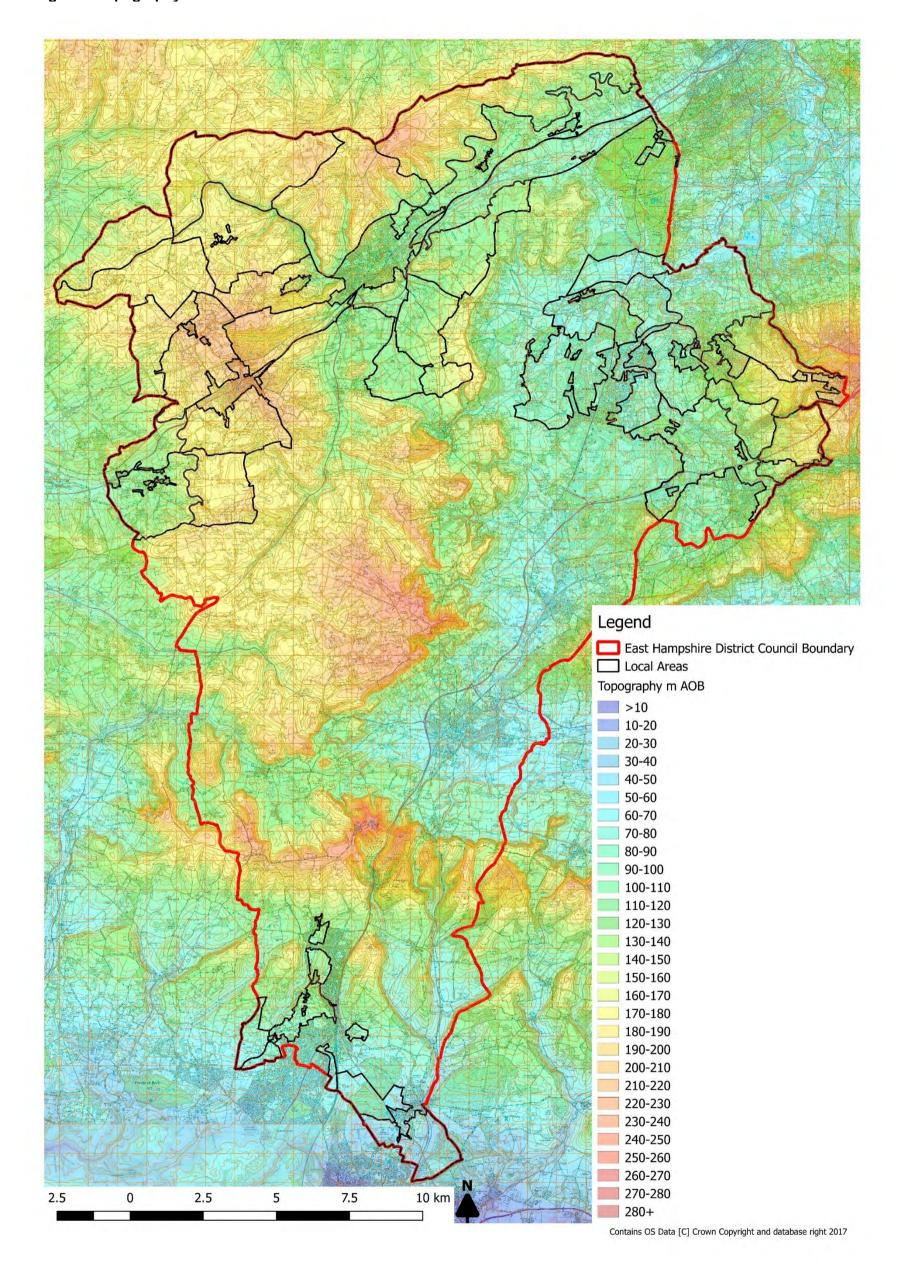


Figure 8 Nature conservation

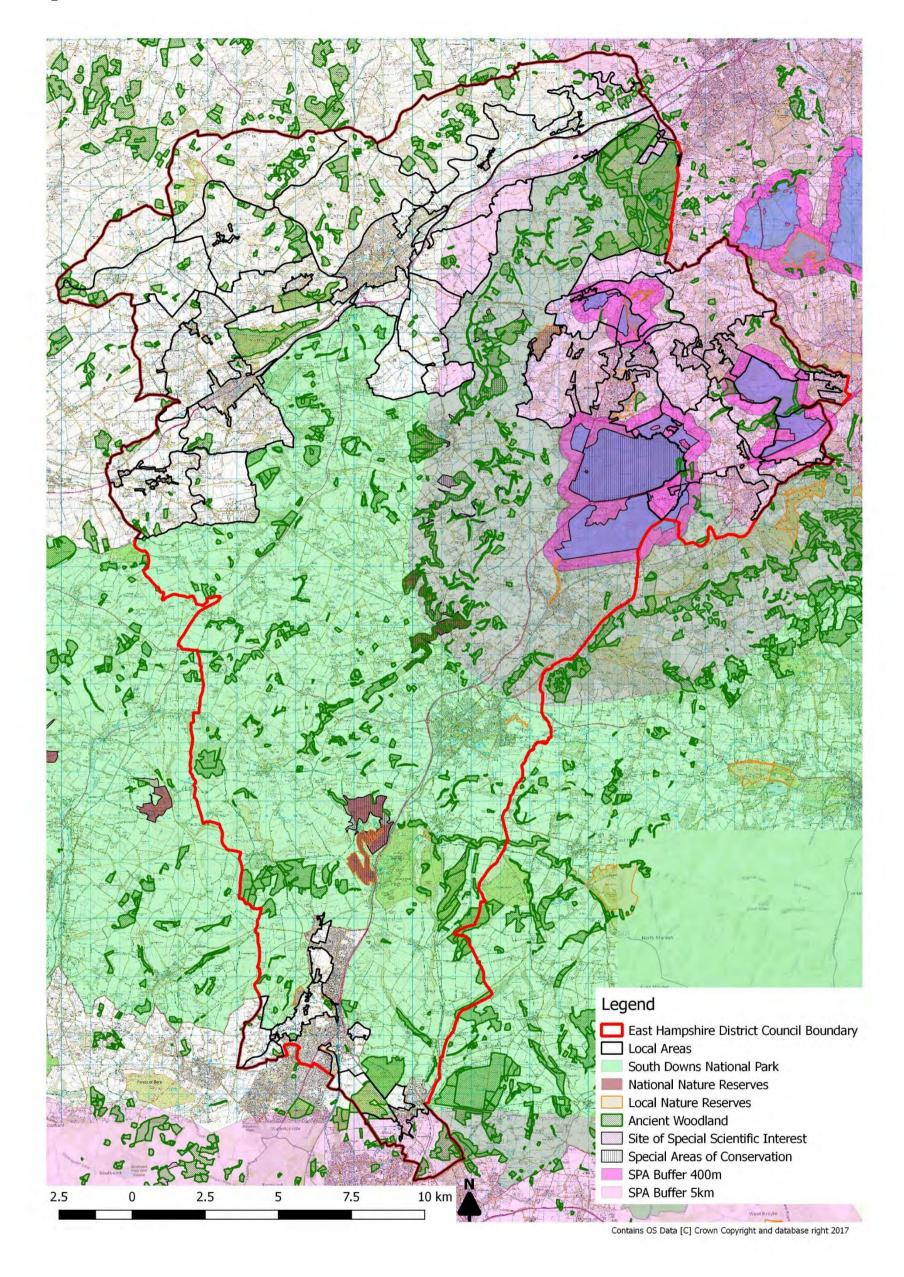


Figure 9 Historic Designations

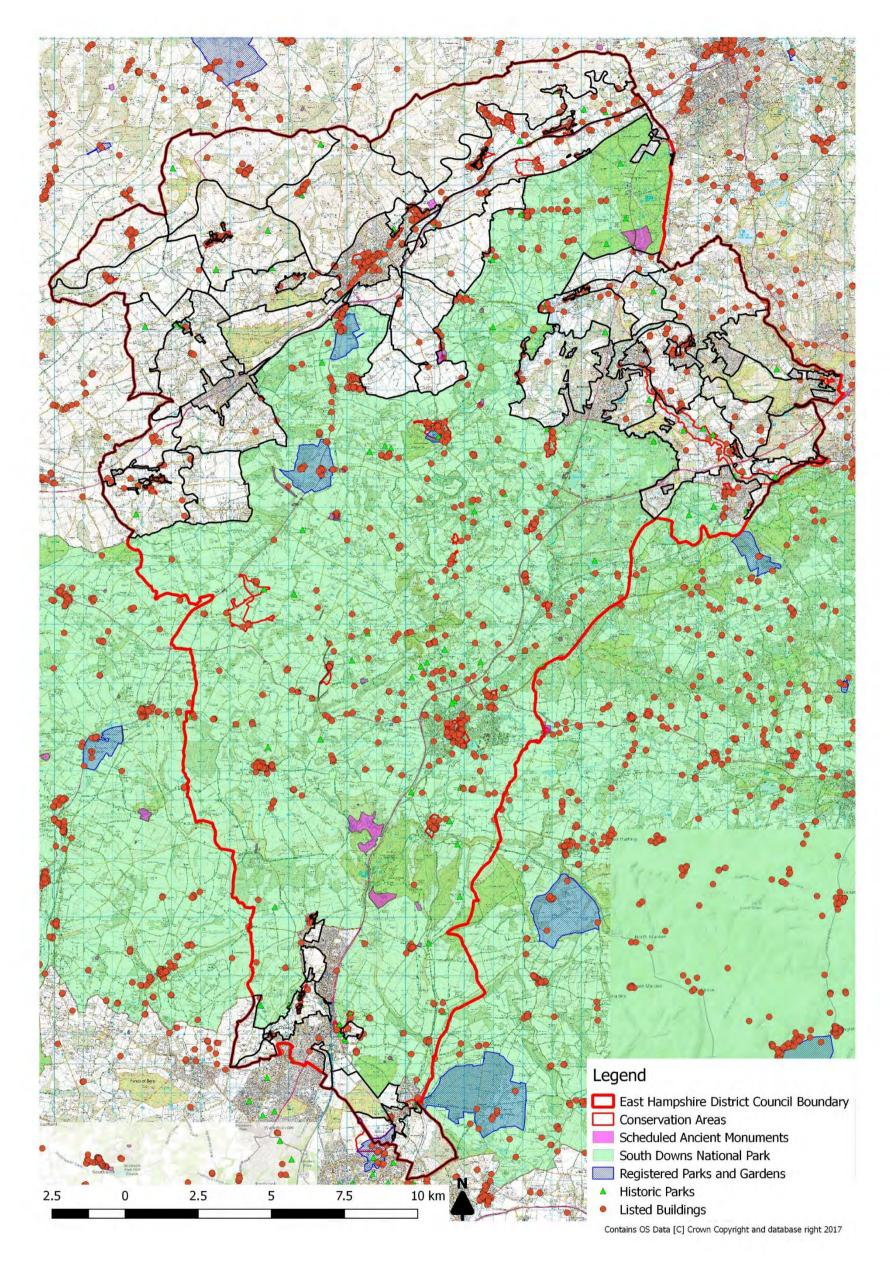


Figure 10 Public access

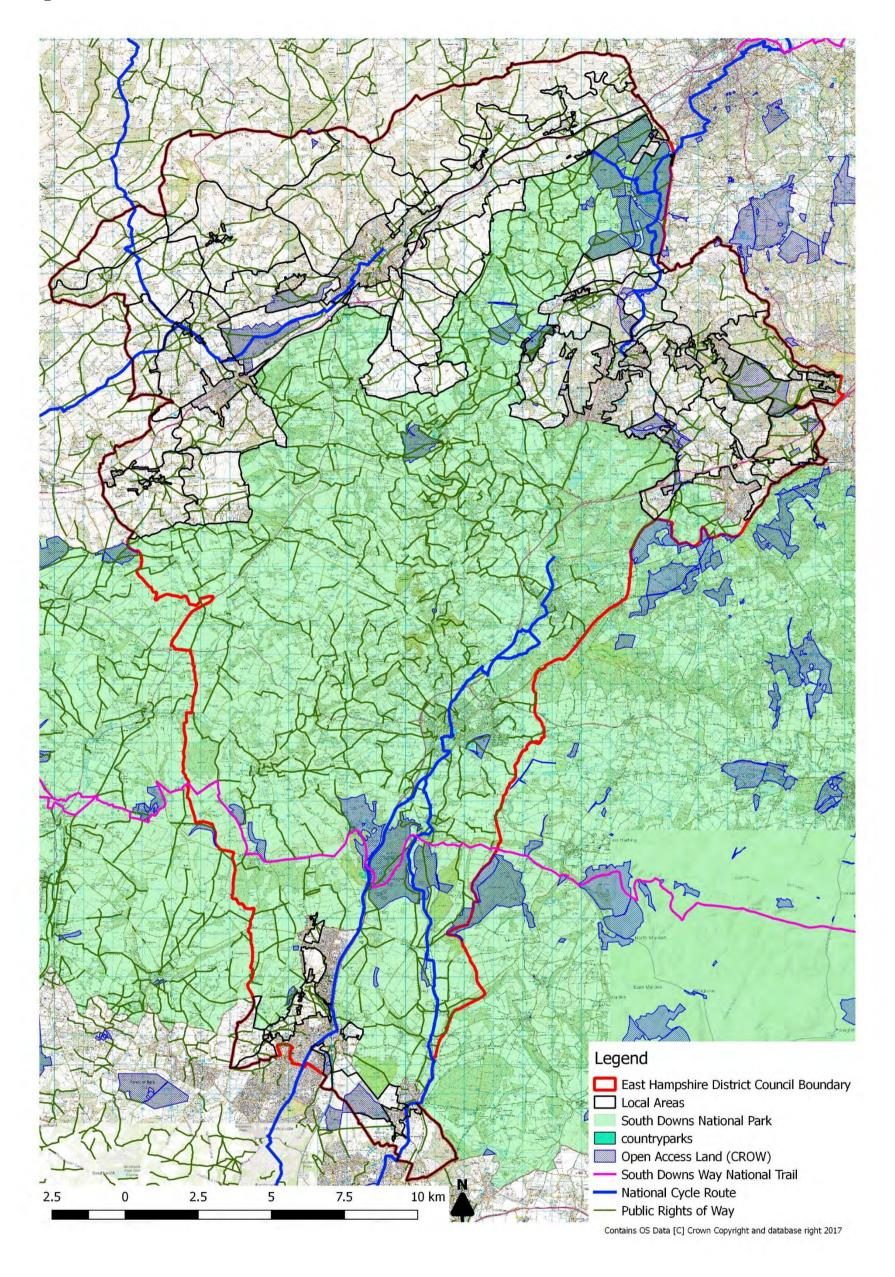


Figure 11 Flood zones

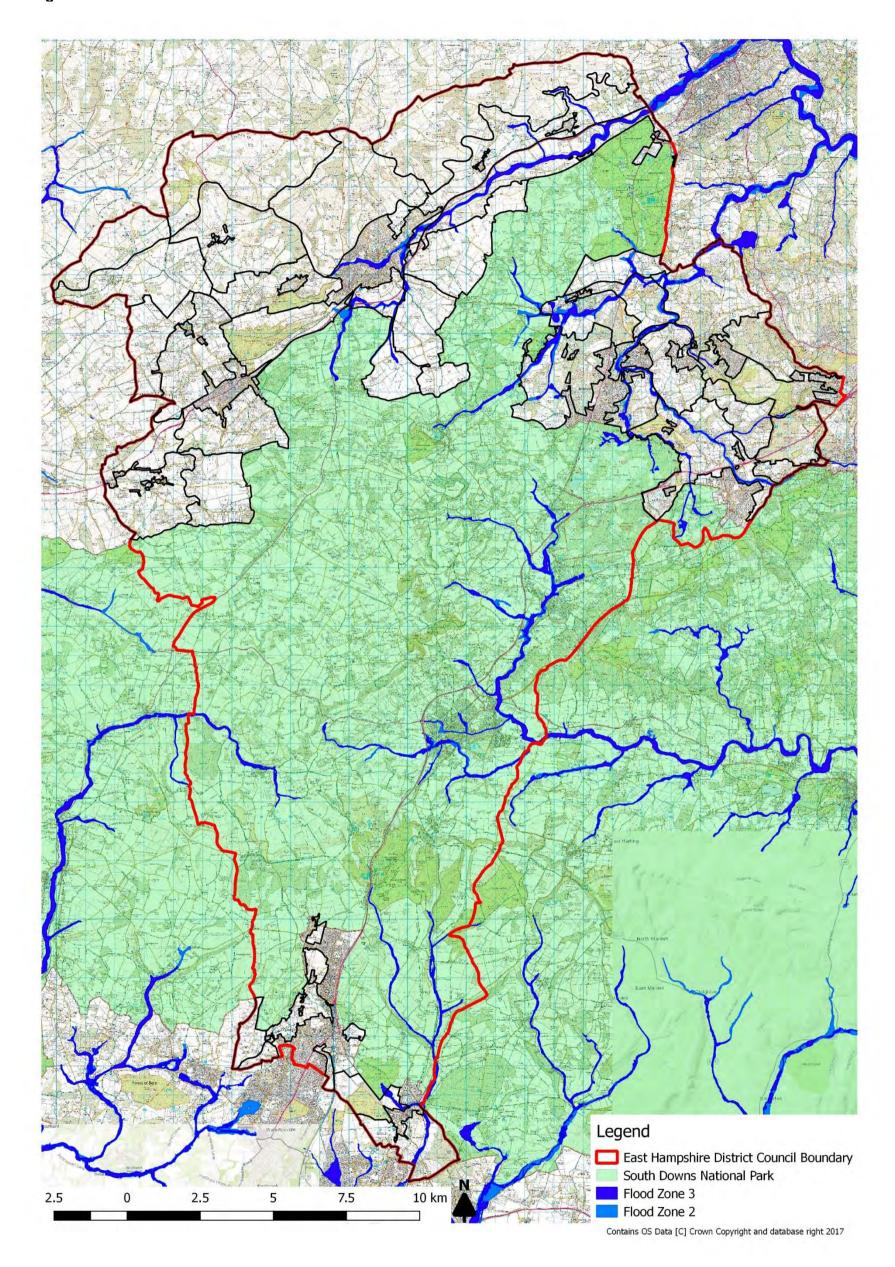


Figure 12 Landscape capacity summary map – North

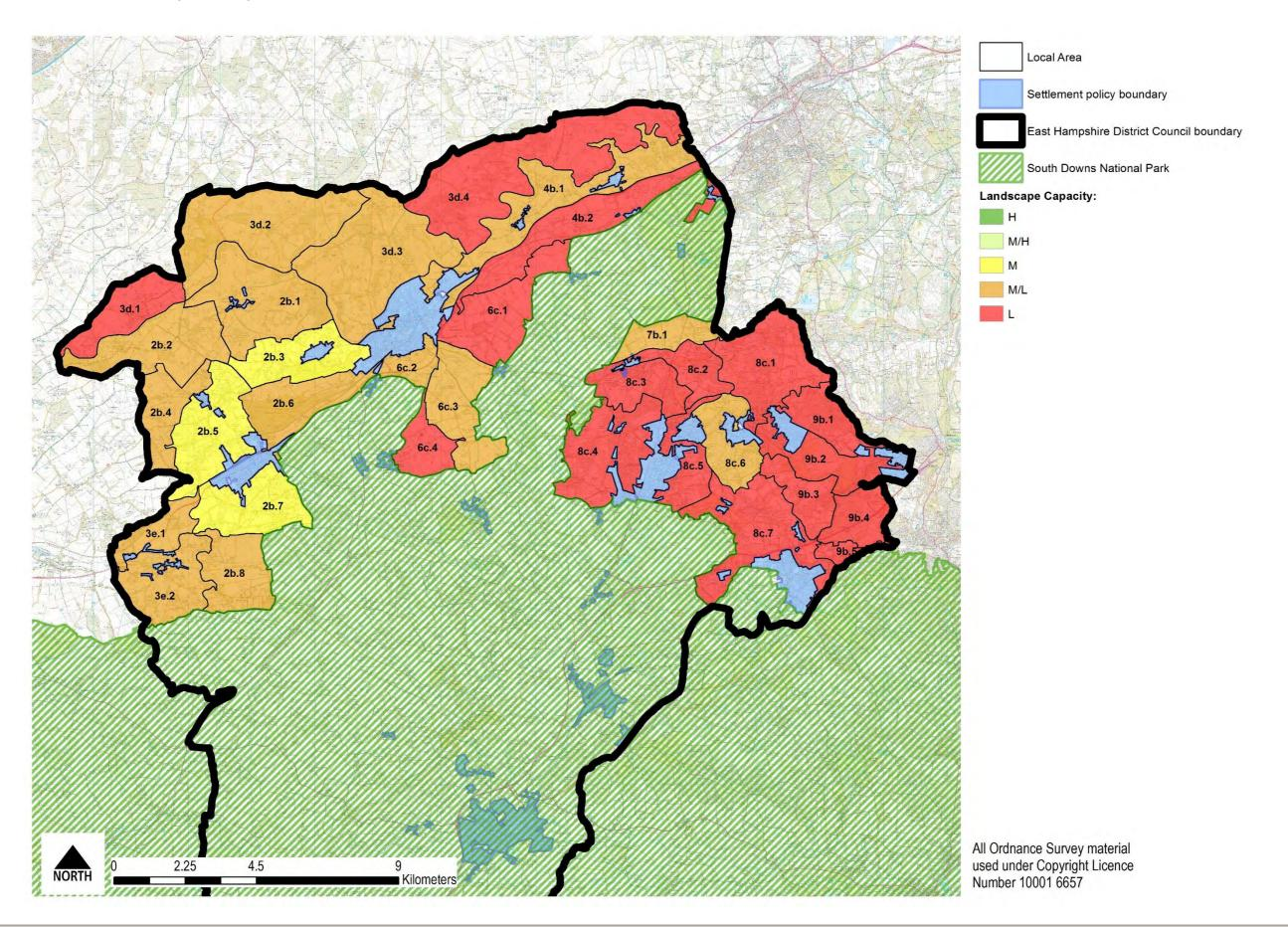
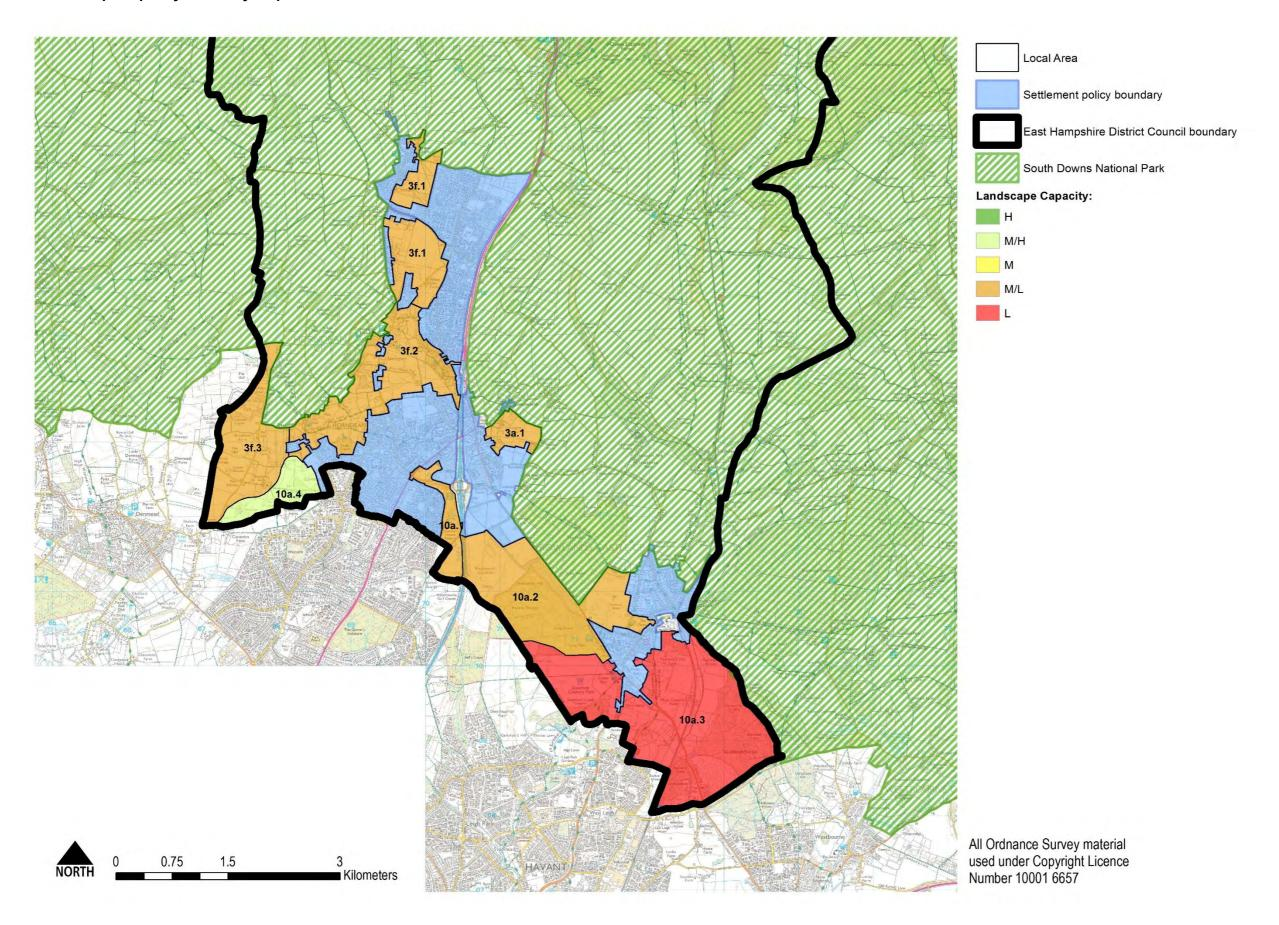


Figure 13 Landscape capacity summary map – South



Appendix B Record sheets (see separate document)

Appendix C Bibliography

- East Hampshire District Landscape Character Assessment (2006)
- Hampshire County Council's 'Hampshire County Integrated Character Assessment' (updated 2011)
- South Downs Integrated Landscape Character Assessment (SDILCA): 2011
- Selborne Local LCA (2014)
- Rowlands Castle Local LCA (2012)
- Landscape Character Assessment Guidance for England and Scotland (2002)
- Surrey Hills AONB Management Plan (2014-2019)
- South Downs National Park Background Paper on Landscape (September 2017)

Appendix D Glossary

AONB Area of Outstanding Natural Beauty

Assart A piece of land cleared of trees and bushes in preparation for cultivation

BOA Biodiversity Opportunity Area
BAP Biodiversity Action Plan

Copse An area of closely planted trees
EIA Environmental Impact Assessment

GLVIA Guidelines for Landscape and Visual Impact Assessment (Landscape Institute/IEMA, 2013)

HE Historic England

Ladder fields Fields with long wavy-edged parallel boundaries that often run for several kilometres over chalk uplands

LCA Landscape Character Area
LCT Landscape Character Type
LDF Local Development Framework
NDP Neighbourhood Development Plan

PRoW Public Right of Way

SAC Special Area of Conservation

SANG Suitable Alternative Natural Greenspace

SM Scheduled Monument

SINC Site of Importance for Nature Conservation

SPA Special Protection Area

SPD Supplementary Planning Document SSSI Site of Special Scientific Interest

VDS Village Design Statement