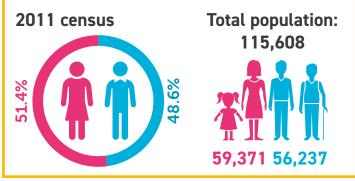
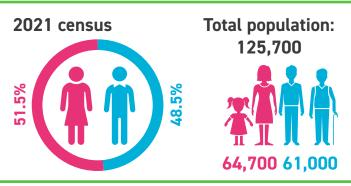

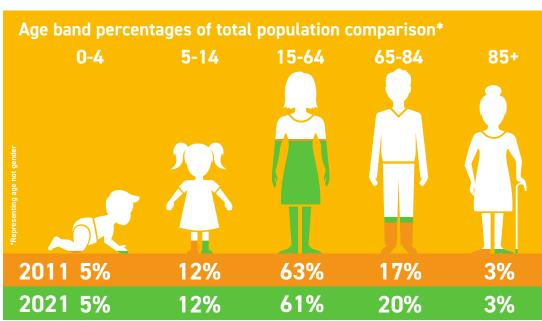
## **EAST HAMPSHIRE DISTRICT POPULATION - WHO ARE WE?**

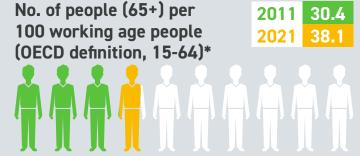














**Density (residents** per square kilometre)



**Density (residents** per square kilometre)

27.3 2011 2021 26.9 No. of under-15s per 100 working age people



(OECD definition, 15-64)\*

\*OECD is Organisation for Economic Co-operation and Development, The Office for National Statistics (ONS) has not yet released Census 2021 data for age range 16-64.